

India Meteorological Department (Ministry of Earth Sciences)

BULLETIN NUMBER: 17 (BOB/04/2021)

TIME OF ISSUE: 0345 HOURS IST DATED: 27.09.2021

FROM: INDIA METEOROLOGICAL DEPARTMENT (FAX NO. 24643965/24699216/24623220)

TO: CONTROL ROOM, NDM, MINISTRY OF HOME AFFAIRS (FAX.NO. 23093750)

CONTROL ROOM NDMA (FAX.NO. 26701729)

CABINET SECRETARIAT (FAX.NO.23012284, 23018638)

PS TO HON'BLE MINISTER FOR S & T AND EARTH SCIENCES (FAX NO.23316745)

SECRETARY, MOES, (FAX NO. 24629777)

H.Q. (INTEGRATED DEFENCE STAFF AND CDS) (FAX NO. 23005137/23005147)

DIRECTOR GENERAL, DOORDARSHAN (23385843)

DIRECTOR GENERAL, AIR (23421105, 23421219)

PIB MOES (FAX NO. 23389042)

UNI (FAX NO. 23355841)

D.G. NATIONAL DISASTER RESPONSE FORCE (NDRF) (FAX NO. 26105912, 2436 3260)

DIRECTOR, PUNCTUALITY, INDIAN RAILWAYS (FAX NO. 23388503)

CHIEF SECRETARY, GOVT. OF ODISHA (FAX NO. 0674 -2536660)

CHIEF SECRETARY, GOVT. OF WEST BENGAL (FAX NO. 033-22144328)

CHIEF SECRETARY, ANDAMAN & NICOBAR ISLANDS (FAX NO. 03192-232656)

CHIEF SECRETARY, ANDHRA PRADESH (FAX NO. 0863-2441029, 08645-246600)

CHIEF SECRETARY, TELANGANA (FAX NO. 040-23453700)

CHIEF SECRETARY, CHATTISGARH (FAX NO 0771-2221206)

CHIEF SECRETARY, TAMIL NADU (FAX NO 044-25672304)

CHIEF SECRETARY, PUDUCHERRY (FAX NO 0413-2334145)

CHIEF SECRETARY, MAHARASHTRA (FAX NO 022-22028594)

Sub: Cyclonic Storm 'Gulab' (pronounced as Gul-Aab) weakened into a Deep Depression over north Andhra Pradesh and adjoining south Odisha

The Cyclonic Storm 'Gulab' (pronounced as Gul-Aab) over north Andhra Pradesh and adjoining south Odisha moved westwards with a speed of 14 kmph during last 06 hours, weakened into a Deep Depression and lay centered at 0230 hrs IST of 27th September 2021 over north Andhra Pradesh and adjoining south Odisha near Lat. 18.4°N and Long. 83.0°E, about 220 km west-southwest of Gopalpur (Odisha), 130 km east-southeast of Jagdalpur (Chhattisgarh) and 120 km west of Kalingapatnam (Andhra Pradesh).

It is likely to move west-northwestwards and weaken further into a Depression during next 06 hours.

Forecast track and intensity are given in the following table:

Date/Time(IST)	Position	Maximum sustained surface	Category of cyclonic
	(Lat. ⁰ N/ long. ⁰ E)	wind speed (Kmph)	disturbance
27.09.21/0230	18.4/83.0	50-60 gusting to 70	Deep Depression
27.09.21/0530	18.5/82.4	45-55 gusting to 65	Deep Depression
27.09.21/1130	18.6/81.6	40-50 gusting to 60	Depression
27.09.21/1730	18.7/80.8	30-40 gusting to 50	Well Marked Low

Warnings:

(i) Rainfall

27th Sept.: Light to moderate rainfall at most places with heavy to very heavy & extremely heavy falls at isolated places very likely over north Coastal Andhra Pradesh, south Chhattisgarh, Telangana & Vidarbha; heavy to very heavy falls at isolated places over Odisha and heavy rainfall at isolated places over coastal West Bengal & North Chattisgarh.

(ii) Wind warning

- Squally wind, speed reaching 50-60 kmph gusting to 70 kmph, very likely to prevail over Northwest and adjoining Westcentral Bay of Bengal during next 06 hours and decrease thereafter becoming 40-50 gusting to 60 kmph over these areas for subsequent 12 hours.
- Squally wind, speed reaching 50-60 kmph gusting to 70 kmph, is likely to prevail along & off north Andhra Pradesh (Srikakulam, Vizianagaram, Visakhapatnam Districts) and south Odisha districts of Raigada, Koraput, Gajapati, Navrangpur and Malkangiri during next 06 hours and decrease thereafter becoming 40-50 gusting to 60 kmph over these areas for subsequent 12 hours.
- Squally wind, speed reaching 40-50 kmph gusting to 60 kmph likely to prevail along & off remaining parts of south Odisha & north Andhra Pradesh during next 12 hours.

(iii) Sea condition

- Sea condition will be rough to very rough over Northwest and adjoining Westcentral Bay of Bengal and along and off Odisha, West Bengal and North Andhra Pradesh coasts during next 12 hours and improve gradually thereafter.
- Sea condition will be rough to very rough over eastcentral & adjoining northeast Bay of Bengal during next 12 hours.

(iv) Fishermen Warning

- The fishermen are advised not to venture into northwest & adjoining westcentral Bay of Bengal and along & off Odisha, West Bengal & North Andhra Pradesh coasts during next 24 hours.
- The fishermen are advised not to venture into eastcentral & adjoining northeast Bay of Bengal and Andaman Sea during next 12 hours.

(vii) EXPECTED IMPACT & ACTION SUGGESTED due to Strong winds & very Heavy/Extremely heavy Rainfall.

- Damage to thatched huts.
- Minor damage to power and communication lines due to breaking of branches and uprooting of trees.
- Major damage to Kutcha and minor damage to Pucca roads.
- Sea water inundation in low lying areas after erosion of Kutcha embankments.
- Localized Flooding of roads, inundation and water logging in low lying areas and closure of underpasses mainly in urban areas of the above region.
- Occasional reduction in visibility due to heavy rainfall.
- Disruption of traffic in cities due to water logging in roads. Possibilities of damage to vulnerable structure.
- Localized Landslides/Mudslides
- Damage to standing crops and horticulture including paddy, banana, papaya trees and orchards due to inundation and strong winds.
- It may lead to riverine flooding in some river catchments (for riverine flooding please visit Web page of CWC)

Action Suggested

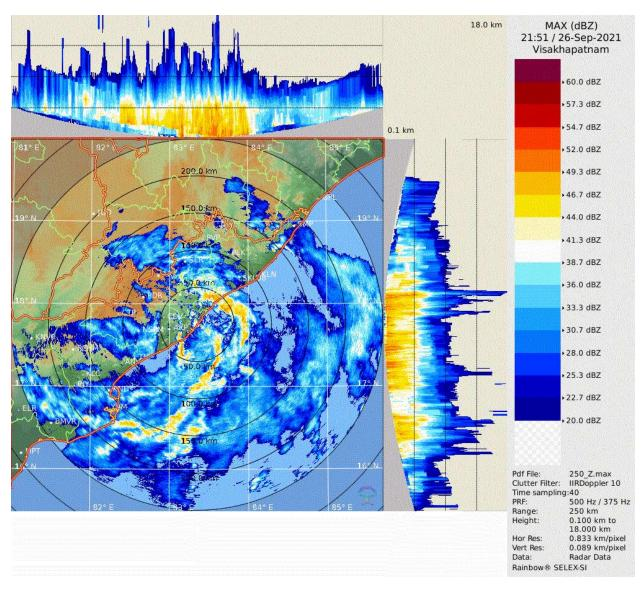
- Complete suspension of fishing operations, onshore & off-shore activities over the above region till 27th Sept. morning.
- Stay indoors and in safe places.
- Avoid staying in vulnerable structure.
- Avoid going to areas that face the water logging problems often.
- Check for traffic congestion on your route before leaving for your destination.
- Follow any traffic advisories that are issued in this regard.
- Follow IMD warnings for updates

(Ananda Kumar Das) Scientist E, RSMC, New Delhi

Next bulletin will be issued at 0830 hrs IST of today, the 27th September, 2021.

Copy to: ACWC Kolkata/ Chennai/CWC Bhubaneswar/CWC Visakhapatnam/MC Ranchi/MC Hyderabad/MC Raipur

LEGEND: **Heavy Rainfall**: 64.5 to 115.5mm, **Very Heavy Rainfall**: 115.6 to 204.4mm, **Extremely Heavy Rainfall**: 204.5mm or more. **Many Places**: 51% to 75% of the stations, **Most Places**: more than 76% of total stations, **Isolated Places**: Less than 25% of total stations

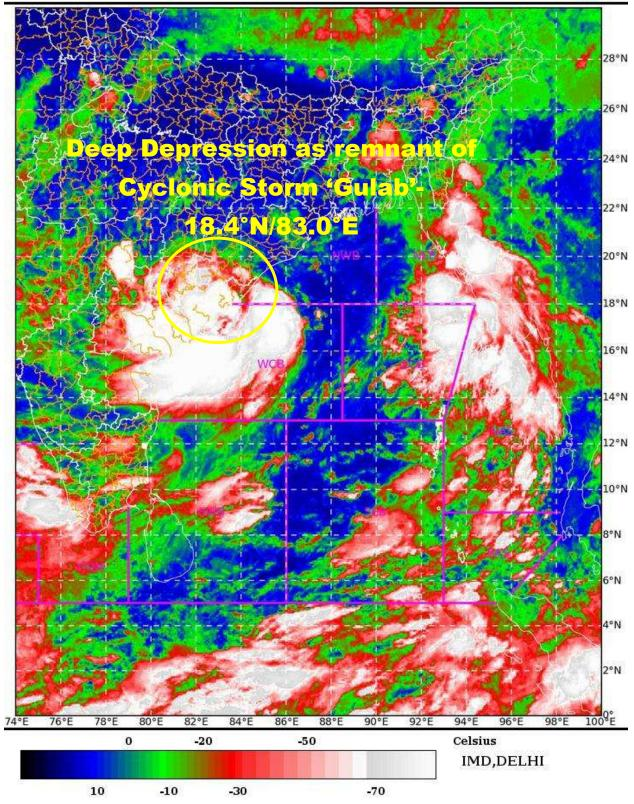


Reflectivity imagery from Doppler weather RADAR Vishakhapatnam based on 0300 hrs IST of 27th September 2021.

SAT : INSAT-3D IMG IMG_TIR1_TEMP 10.8 um 26-09-2021/(2130 to 2156) GMT 27-09-2021/(0300 to 0326) IST

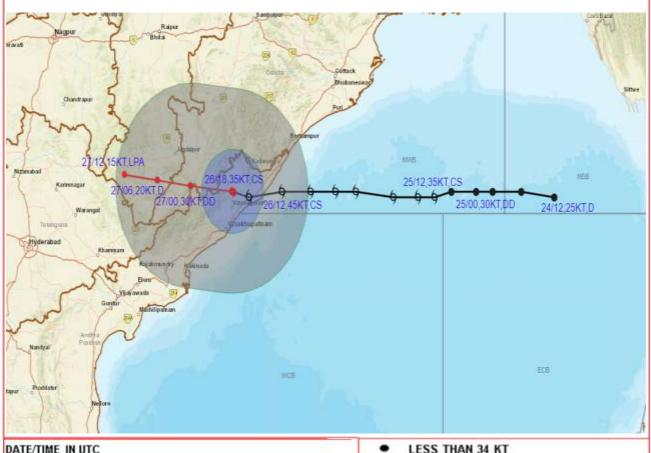


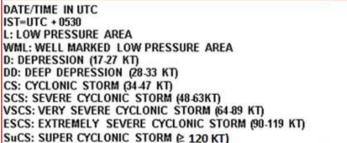
L1C Mercator





OBSERVED AND FORECAST TRACK ALONGWITH QUADRANT WIND DISTRIBUTION OF CYCLONIC STORM GULAB OVER NORTH ANDHRA PRADESH AND ADJOINING SOUTH ODISHA BASED ON 1800 UTC OF 26TH SEPTEMBER. 2021



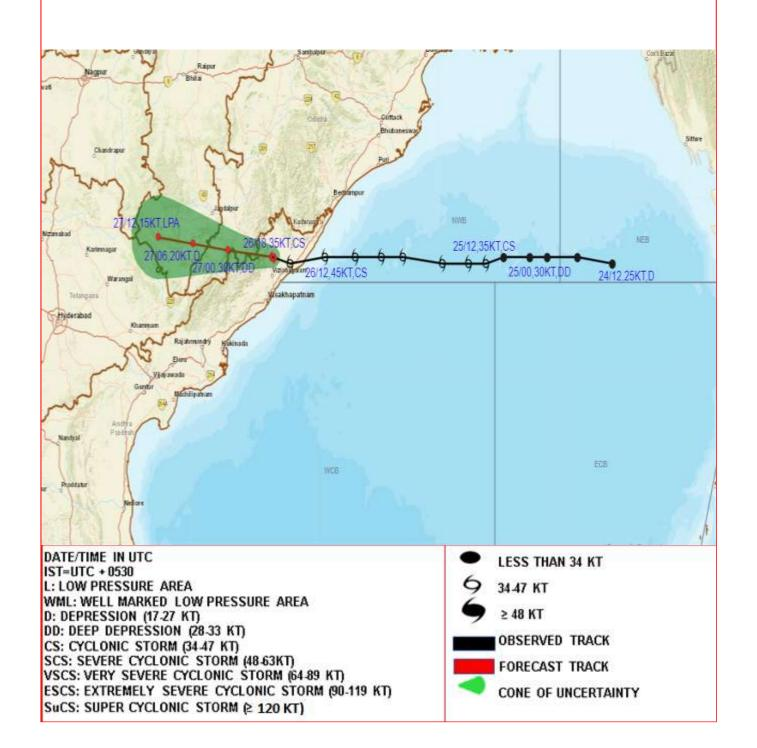


	LESS THAN 34 KT
6	34-47 KT
6	≥ 48 KT
	OBSERVED TRACK
	FORECAST TRACK
	CONE OF UNCERTAINTY
AREA	OF MAXIMUM SUSTAINED WIND SPEED:
1	28-33 KT (52-61 KMPH)
-	34-49 KT (62-91 KMPH)
	50-63 KT (92-117 KMPH)
	≥ 64 KT (≥118 KMPH)
	AREA

IMPACT OVER THE SEA				
MSW (knot/kmph)	Impact	Action		
28-33 (52-61)	Very rough seas	Total suspension of fishing operations		
34-49 (62-91)	High to very high seas	Total suspension of fishing operations		
50-63 (92-117)	Very high seas	Total suspension of fishing operations		
≥ 64 (≥118)	Phenomenal	Total suspension of fishing operations		



OBSERVED AND FORECAST TRACK OF CYCLONIC STORM GULAB OVER NORTH ANDHRA PRADESH AND ADJOINING SOUTH ODISHA BASED ON 1800 UTC OF 26TH SEPTEMBER, 2021



Sub-division wise heavy rainfall warning for next 5 days

